

# India Meteorological Department (Ministry of Earth Sciences)

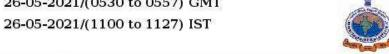
### HOURLY UPDATE ON VERY SEVERE CYCLONIC STORM 'YAAS'

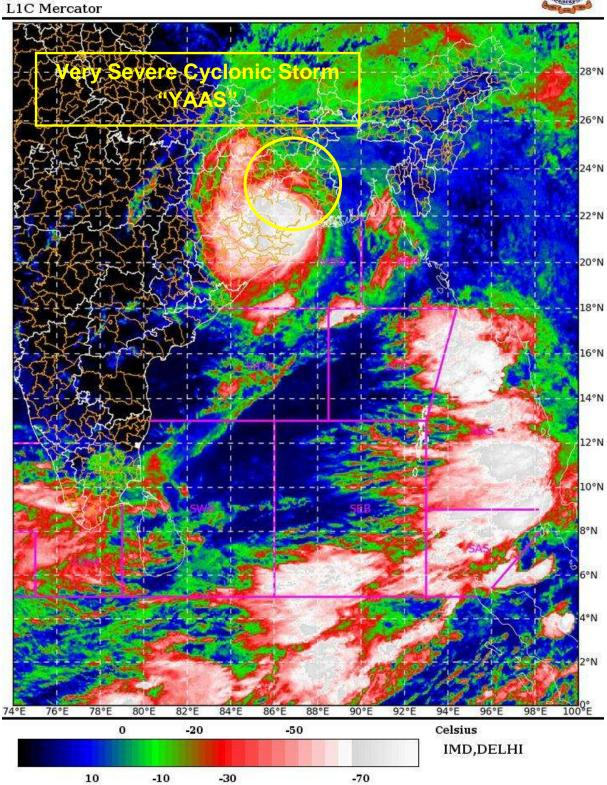
### **BULLETIN NO. 16**

DATE: 26-05-2021 TIME OF ISSUE: 1230 HRS IST

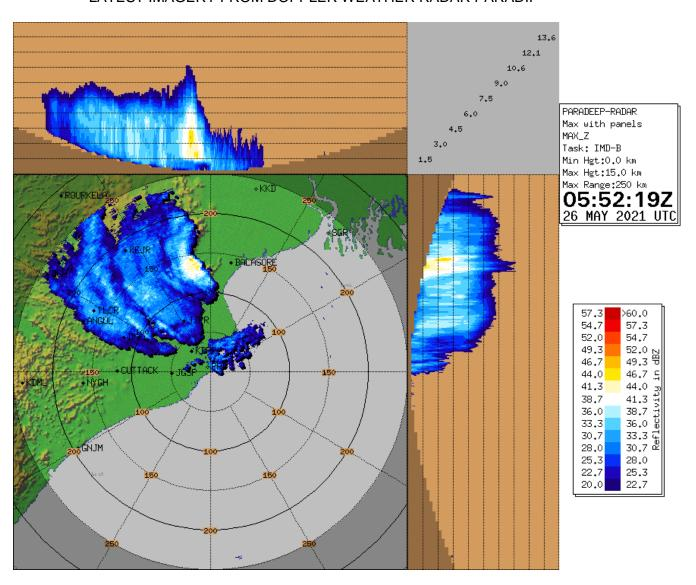
DATE/TIME (IST) OF	BASED ON 26-05-2021 (1130 HRS IST)
OBSERVATION	BASED ON 20-03-2021 (1130 HRS 131)
LOCATION LATITUDE/LONGITUDE	<ul> <li>❖ THE VERY SEVERE CYCLONIC STORM 'YAAS' (PRONOUNCED AS 'YASS') CROSSED NORTH ODISHA COAST ABOUT 20 KM SOUTH OF BALASORE DURING 1030 TO 1130 HOURS IST OF TODAY, THE 26<sup>TH</sup> MAY, 2021 WITH ESTIMATED WIND SPEED OF 130-140 KMPH GUSTING TO 155 KMPH.</li> <li>❖ IT THEN MOVED NORTHWESTWARDS AND LAY CENTRED AT 1130 HRS IST OF THE 26<sup>TH</sup> MAY, 2021 OVER NORTH COASTAL ODISHA</li> </ul>
	NEAR LATITUDE 21.4°N AND LONGITUDE 86.9°E, ABOUT 15 KM SOUTH-SOUTHWEST OF BALASORE.
CURRENT INTENSITY NEAR CENTRE	120-130 KMPH GUSTING TO 145 KMPH
PAST MOVEMENT	MOVED NORTH-NORTHWESTWARDS WITH A SPEED OF ABOUT 24 KMPH DURING PAST 06 HOURS.
FORECAST MOVEMENT AND INTENSITY	IT IS LIKELY TO MOVE NORTH-NORTHWESTWARDS AND WEAKEN GRADUALLY INTO A SEVERE CYCLONIC STORM DURING NEXT 03 HOURS AND INTO CYCLONIC STORM DURING SUBSEQUENT 06 HOURS.
FORECAST RAINFALL	ODISHA: LIGHT TO MODERATE RAINFALL AT MOST PLACES WITH HEAVY TO VERY HEAVY RAINS AT A FEW PLACES WITH EXTREMELY HEAVY FALLS AT ISOLATED PLACES OVER NORTH INTERIOR ODISHA DURING NEXT 24 HOURS AND HEAVY TO VERY FALLS AT ISOLATED PLACES OVER COASTAL ODISHA DURING NEXT 12 HOURS.  WEST BENGAL: LIGHT TO MODERATE RAINFALL AT MOST PLACES WITH HEAVY TO VERY HEAVY RAINFALL AT ISOLATED PLACES OVER MEDINIPUR, JHARGRAM, BANKURA AND HEAVY FALLS AT ISOLATED PLACES OVER SOUTH 24 PARGANAS, PURULIA, NADIA, MURSHIDABAD, EAST BARDHAMAN, HOWRAH, HOOGHLY, KOLKATA, NORTH 24 PARGANAS, HALDIA, DARJEELING, KALIMPONG DISTRICTS ON 26 <sup>TH</sup> MAY  JHARKHAND: LIGHT TO MODERATE RAINFALL AT MOST PLACES WITH HEAVY TO VERY HEAVY RAINFALL AND EXTREMELY HEAVY FALLS AT ISOLATED PLACES ON 26 <sup>TH</sup> & 27 <sup>TH</sup> MAY.
FORECAST WIND SPEED (KMPH)	WIND SPEED WILL DECREASE GRADUALLY BECOMING 90-100 KMPH GUSTING TO 110 KMPH DURING NEXT 03 HOURS AND 60-70 KMPH GUSTING TO 80 KMPH DURING SUBSEQUENT 06 HOURS.
FORECAST STORM SURGE	TIDAL WAVES OF HEIGHT 1-2 METERS ABOVE ASTRONOMICAL TIDE ARE LIKELY TO INUNDATE LOW LYING AREAS OF BALASORE, BHADRAK, MEDINIPUR, SOUTH 24 PARGANAS DISTRICTS DURING NEXT 03 HOURS AND DECREASE GRADUALLY THEREAFTER.

SAT: INSAT-3D IMG IMG\_TIR1\_TEMP 10.8 um 26-05-2021/(0530 to 0557) GMT





#### LATEST IMAGERY FROM DOPPLER WEATHER RADAR PARADIP





OBSERVED AND FORECAST TRACK ALONGWITH CONE OF UNCERTAINITY OF VERY SEVERE CYCLONIC STORM "YAAS" OVER NORTH COASTAL ODISHA BASED ON 0600 UTC OF 26th MAY, 2021

Asansol Durgapur

Jharkhand

Dhaka

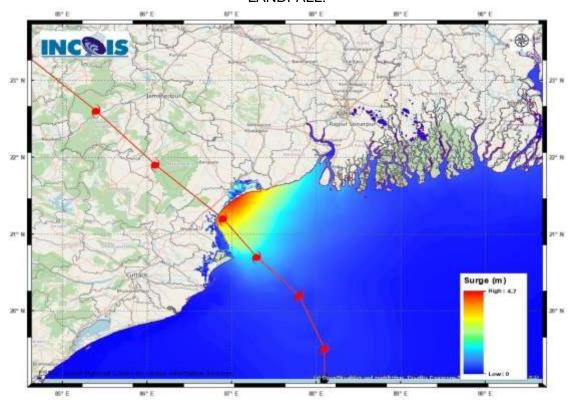
Faridpur



OBSERVED AND FORECAST TRACK ALONGWITH QUADRANT WIND DISTRIBUTION OF VERY SEVERE CYCLONIC STORM "YAAS" OVER NORTH COASTAL ODISHA BASED ON 0600 UTC OF 26<sup>th</sup> MAY, 2021

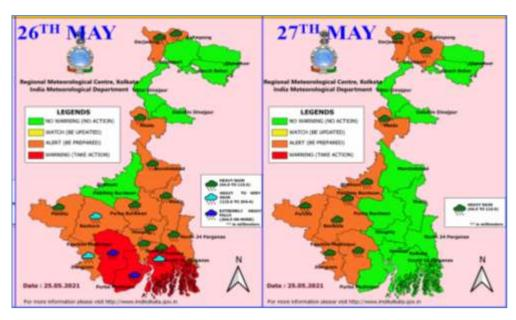


# STORM SURGE FORECAST AROUND THE TIME OF LANDFALL:

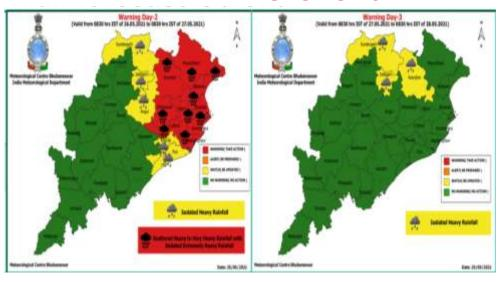


MANDAL/TALUK	DISTRICT	STATE / UNION TERRITO RY	NEAREST PLACEOF HABITATIO N	STORM SURGE (M)	EXPECTED INUNDATION EXTENT (KM)
BALESHWAR	BALESHWAR	ODISHA	KUMBHIRGARI	2.2-4.7	UPTO 3.53
BHADRAK	BHADRAK	ODISHA	MOHANPUR	1.5-3.9	UPTO 9.00
JAGATSINGHPUR	JAGATSINGHAPUR	ODISHA	MUSADIA	0.3-0.5	UPTO 0.28
KENDRAPARHA	KENDRAPARA	ODISHA	TIKAYAT NAGAR	0.2-1.7	UPTO 5.47
KANTHI	PURBA MEDINIPUR	WEST BENGAL	SAFAR CHATA	0.5-2.9	UPTO 1.50
DIAMOND HARBOUR	SOUTH 24 PARGANAS	WEST BENGAL	CHAKLOKNATH	0.2-1.2	UPTO 0.78
BASIRHAT	NORTH 24 PARGANAS	WEST BENGAL	AMLAMETHI	0.3-1.0	UPTO 0.37
TAMLUK	PURBA MEDINIPUR	WEST BENGAL	JAMITTA	0.3-1.3	UPTO 0.42
ULUBERIYA	HAORA	WEST BENGAL	DENANCHAR ORPHULICHAR	0.3-0.5	UPTO 0.42

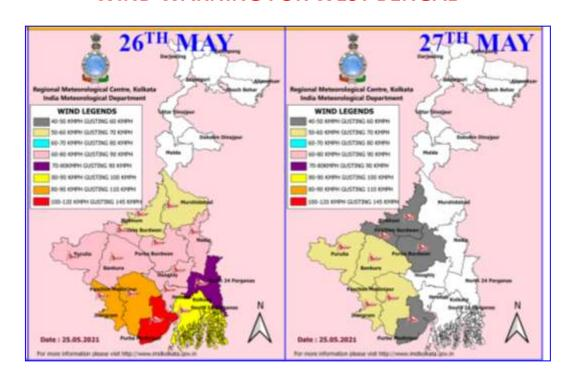
# **RAINFALL WARNING FOR WEST BENGAL**



# **RAINFALL WARNING FOR ODISHA**



### WIND WARNING FOR WEST BENGAL



# WIND WARNING FOR ODISHA

